

Seyed Shokouhzadeh Executive Director

EVANSVILLE METROPOLITAN PLANNING ORGANIZATION TECHNICAL COMMITTEE MINUTES

Regular meeting held at 10:00 a.m. in Room 318 Civic Center Complex – Administration Building Evansville, Indiana

October 5, 2017

The following are minutes and not intended to be a verbatim transcript. An audio version of the proceedings can be heard or viewed on our website at www.evansvillempo.com.

ROLL CALL

Members Present:

Antonio Johnson, Nick Hall, Mark Butler, Brian Aldridge, Bill Harty, Angie Higgins, Derek Morris, Anne Estes, Marshall Carrier, Larry Ordner, Thomas Witt, Carol Hagedorn, Doug Boom, Valerie Cockrum, Joseph Weller, Brenda Wethington, John Stoll, Janelle Lemon, Steve Nicaise

Evansville MPO Staff Present: Seyed Shokouhzadeh, Pam Drach, Craig Luebke, Matt Schriefer, Laura Lamb, Kari Akin, Erin Schriefer

John Stoll directed the meeting.

<u>1. APPROVAL OF MINUTES</u>

Bill Harty made a motion for approval and Angie Higgins seconded the motion; motion carried.

2. OLD BUSINESS

A. Project Update- presented by Pam Drach

CITY OF HENDERSON

North Green River Road Sidewalk Extension, Bend Gate Rd to Osage Dr: The City is working with KYTC to initiate design services.

WARRICK COUNTY

Oak Grove Road: The project has been moved to the January 18, 2018 letting.

Evansville Metropolitan Planning Organization

EMPO Technical Committee Minutes October 5, 2017 Page 2

<u>KYTC</u>

<u>US 60, KY 425/Henderson Bypass to Waverly:</u> Paving in front of the Henderson Community College started this week. This final round of paving should substantially complete the project. The target completion date is October 13, 2017.

<u>US Highway 60, Spottsville Bridge:</u> A public meeting has been scheduled for Thursday, October 19, 2017 from 5:00 PM to 7:00 PM at the Spottsville Elementary School. There will be a brief presentation at 6:00 PM. For the remainder of the time, KYTC staff will be available to answer questions.

This item was informational and did not require a committee action.

3. NEW BUSINESS

A. FY 2018-2021 TIP Administrative Modifications – presented by Craig Luebke

An Administrative Modification to the FY 2018-2021 Transportation Improvement Program (TIP) was processed on September 13, 2017.

The City of Henderson requested the following modification:

<u>Item# 02-713.00:</u> Wathen Lane: Bridge replacement. Replace existing bridge with box culvert and guardrails. Add project for utilities (U) and construction (CN) in fiscal year 2018. This project is being administratively modified in the current TIP under the rollover provision. The project was programmed in the prior TIP, but did not let as scheduled in fiscal 2017. U costs of \$25,000 will be funded with \$20,000 in federal STP funds and a \$5,000 local match. CN costs of \$200,000 will be funded with \$160,000 in federal STP funds and a \$40,000 local match.

This item was informational and did not require a committee action.

B. I-69 ORX – Brian Aldridge, P.E., Stantec

Brian Aldridge with Stantec provided an update on the Ohio River Crossing project. The audio can be heard on the Evansville MPO website at <u>http://www.evansvillempo.com/Meetings.html</u>. The presentation is also attached.

4. OTHER BUSINESS

None.

5. PUBLIC COMMENTS

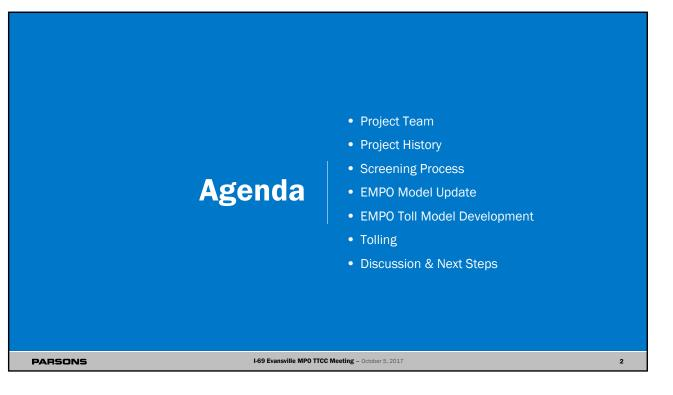
Bill Harty wanted to inform the state that the stacking blocks are separating on the Lloyd Expressway near the railroad tracks and Pigeon Creek on the west side. He also stated that the concrete guardrails are settling. John Stoll said he would pass the request along to the state.

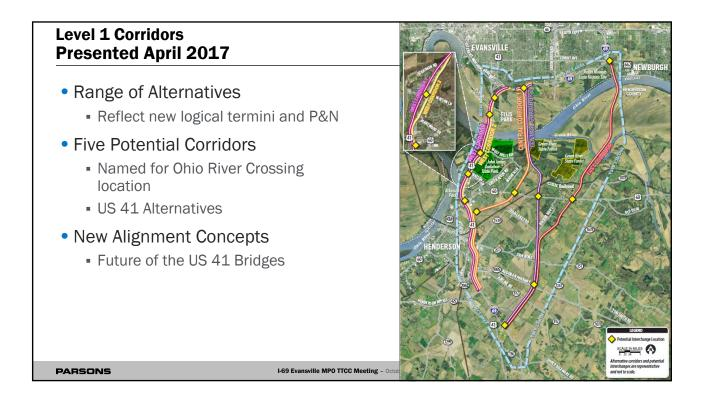
Meeting adjourned.

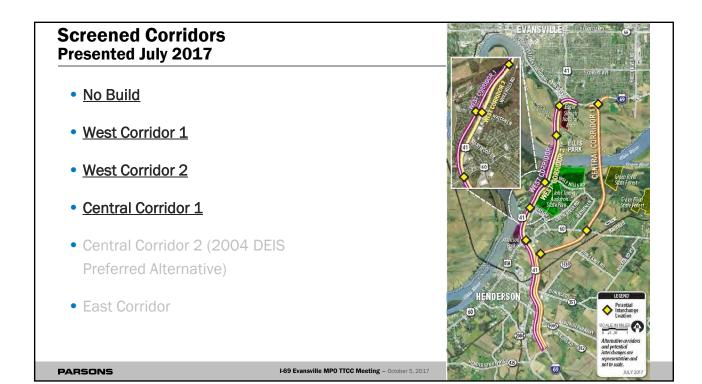
EVANSVILLE MPO TTCC MEETING I-69 UPDATE

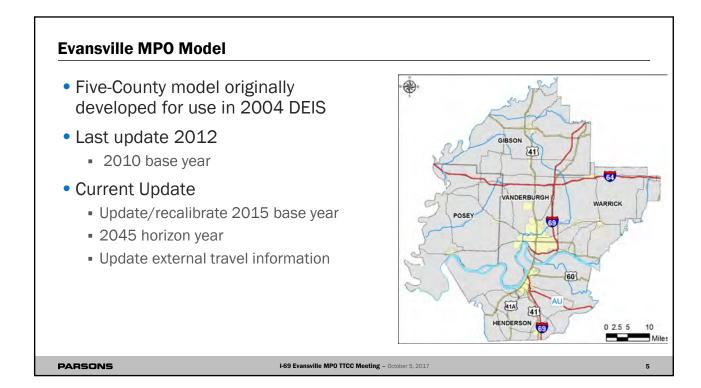
OCTOBER 5, 2017

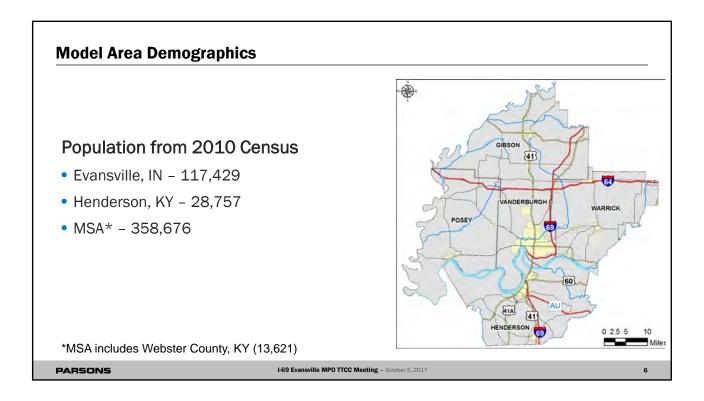


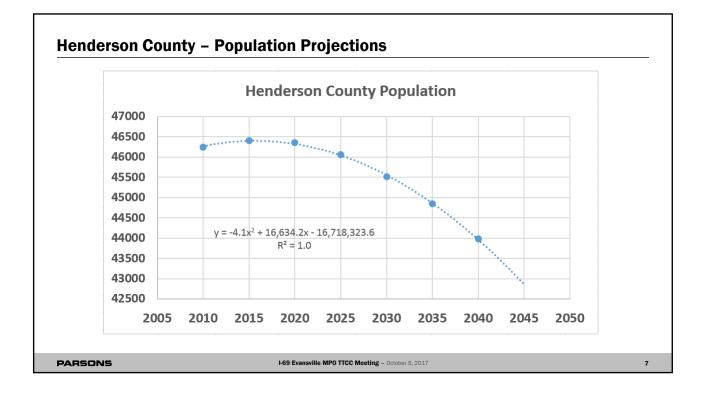


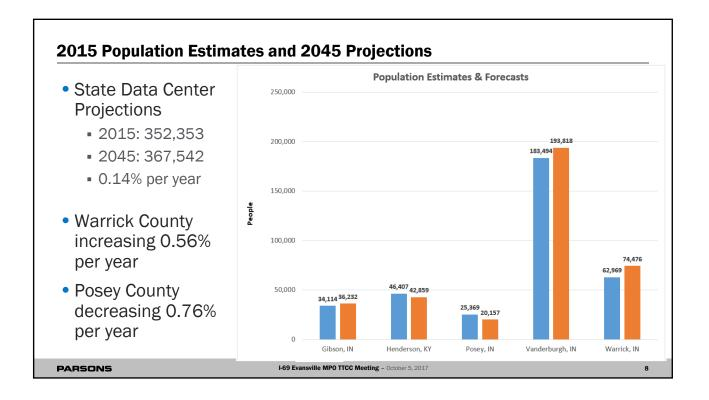


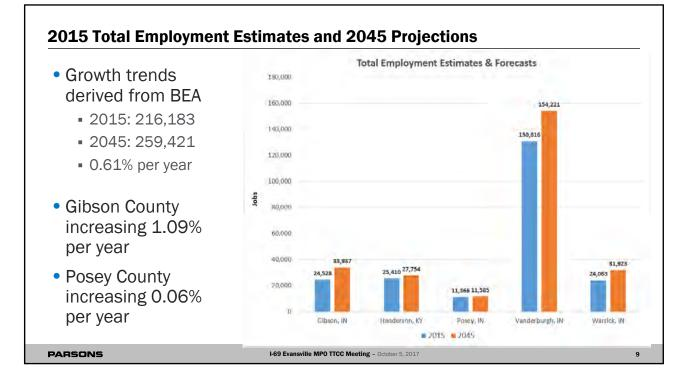










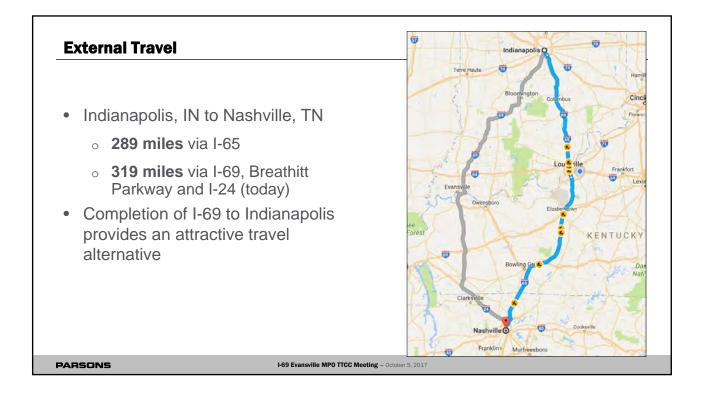


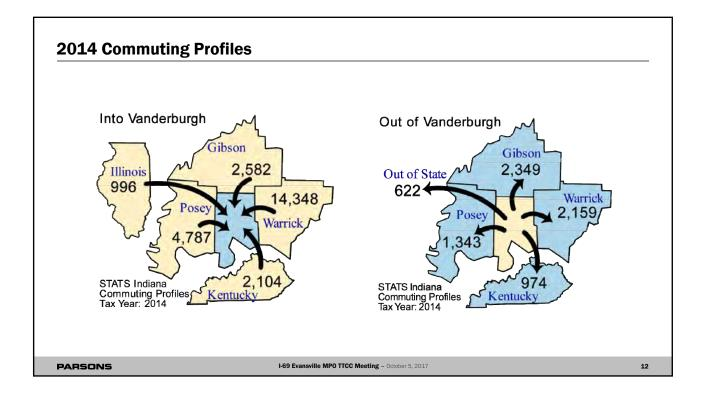
	20	015	2045		
Location	Population	TOTAL Employment	Population	TOTAL Employment	
Gibson, IN	34,114	24,528	36,232	33,937	
Henderson, KY	46,407	25,410	42,859	27,754	
Posey, IN	25,369	11,366	20,157	11,585	
Vanderburgh, IN	183,494	130,816	193,818	154,221	
Warrick, IN	62,969	24,063	74,476	31,923	
TOTAL	352,353	216,183	367,542	259,421	

I-69 Evansville MPO TTCC Meeting - October 5, 2017

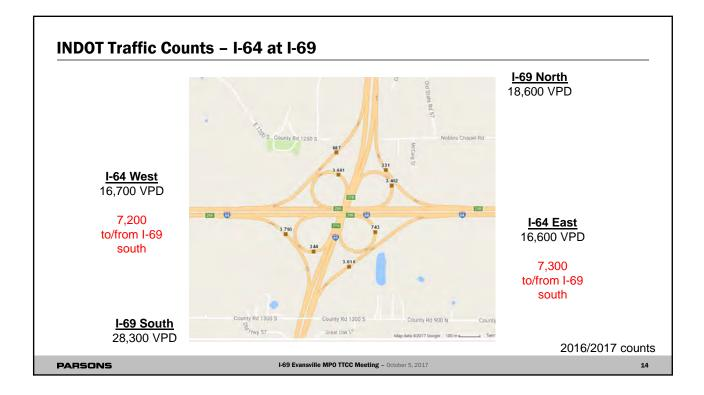
5

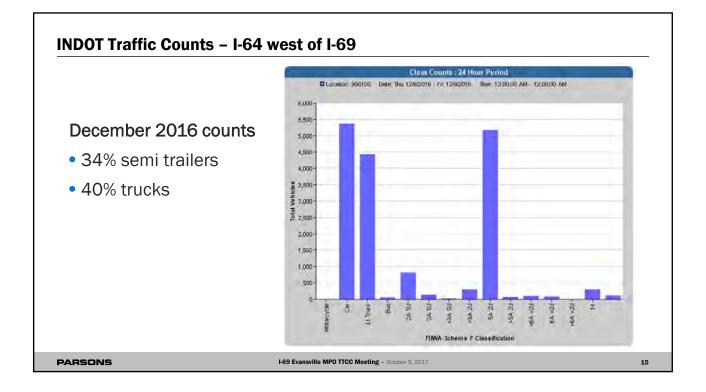
10

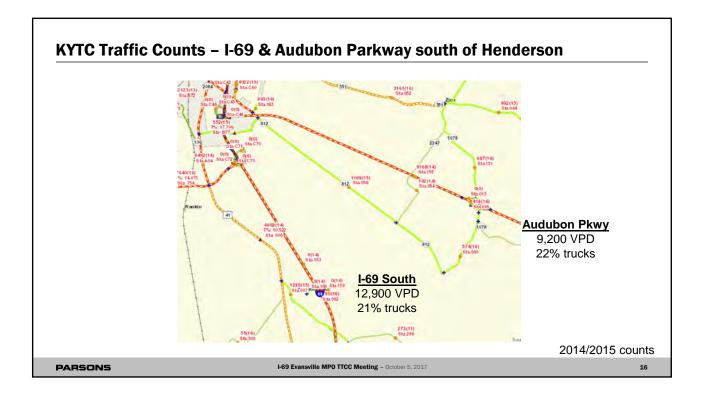


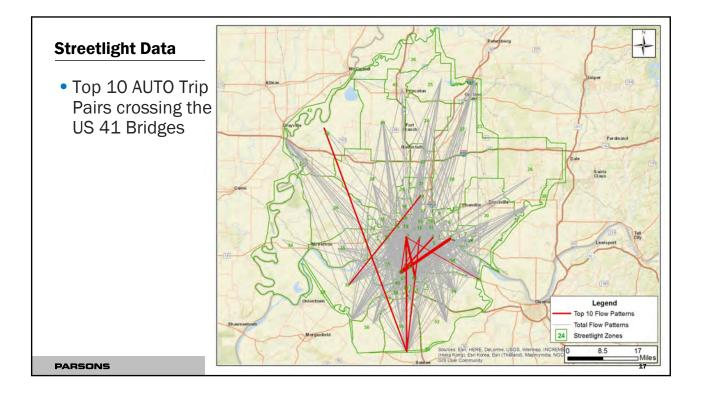


			DEST		JNTY		
	County-to-County Commuter Flow	Gibson	Henderson	Posey	Vanderburgh	Warrick	
~	Gibson	10,275	18	188	3,294	264	
ORIGIN COUNTY	Henderson	235	13,557	77	3,526	462	4,300
0 N	Posey	267	138	5,739	5,730	181	
ORIGI	Vanderburgh	2,926	1,055	1,900	73,252	3,724	
U	Warrick	694	491	268	14,734	10,801	
			1,702				







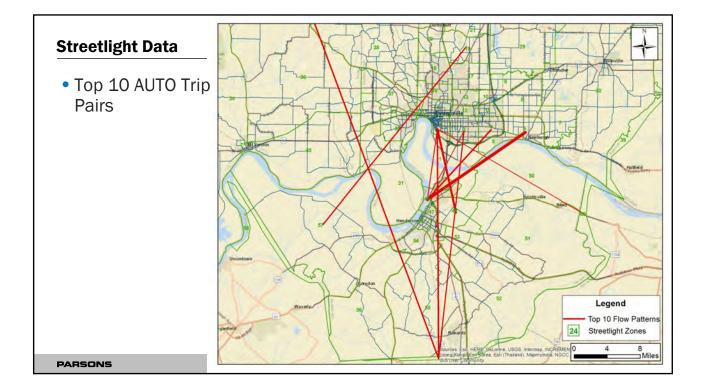


 Newburgh (IN 66 & 662 E) to North-Central Henderson 	3.38%
 Evansville CBD to East Henderson 	2.92%
Evansville CBD to South Externals	1.96%
SE Inner Evansville (Newburgh Rd) to North-Central Henderson	1.95%
NW Externals (I-64, IN 64 & 66 W) to South Externals (I-69 & US 41 S)	1.95%
 Hillsdale Area (N of Airport) to Geneva Area (US 60, KY 136 & 266 W) 	1.86%
- Eastview Area (NE of 41/69 cloverleaf) to South Externals (I-69 & US 41 S)	1.73%
 Evansville CBD to North-Central Henderson 	1.53%
 Evansville CBD to SE Externals (Audubon Pkwy & US 60 E) 	1.46%
 Eastview Area (NE of 41/69 cloverleaf) to North-Central Henderson 	1.43%

PARSONS

I-69 Evansville MPO TTCC Meeting - October 5, 2017

18

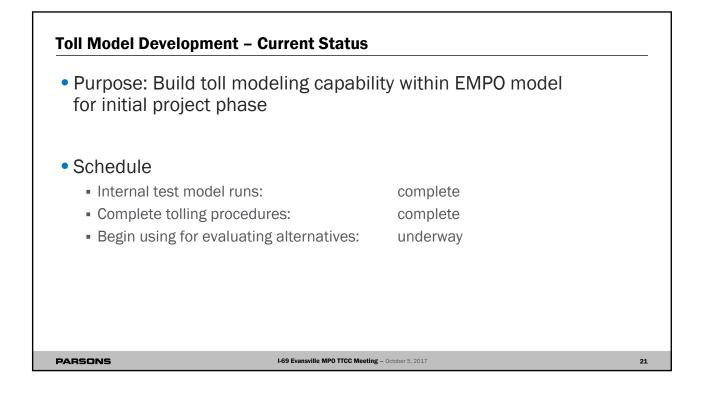


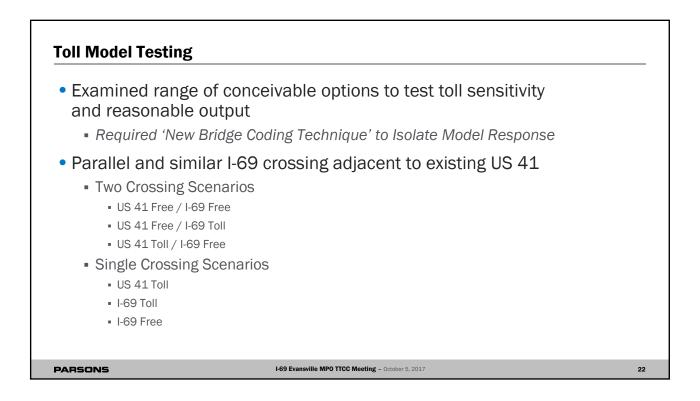
 NW Externals (I-64, IN 64 & 66 W) to South Externals (I-69 & US 41 S) 	12.05%
 Gibson Area to South Externals (I-69 S & US 41 S) 	6.21%
• NW Externals (I-64, IN 64 & 66 W) to Southeast Externals (Audubon Pkwy & US 60 E)	5.68%
• NE Externals (I-69 N, IN 56, 57, 64E, 65) to Southeast Externals (Audubon Pkwy & US 6) E) 4.27%
 I-64 Central (US 41 to I-69) to South Externals (I-69 & US 41 S) 	2.49%
 Cedar Hall Area (NW Evansville) to South Externals (I-69 & US 41 S) 	2.44%
 Earle-Daylight Area to South Externals (I-69 & US 41 S) 	2.22%
 Gibson Area to Southeast Externals (Audubon Pkwy & US 60 E) 	1.88%
 Airport/Melody Hill Area to South Externals (I-69 & US 41 S) 	1.80%
 SW Evansville to South Externals (I-69 & US 41 S) 	1.34%

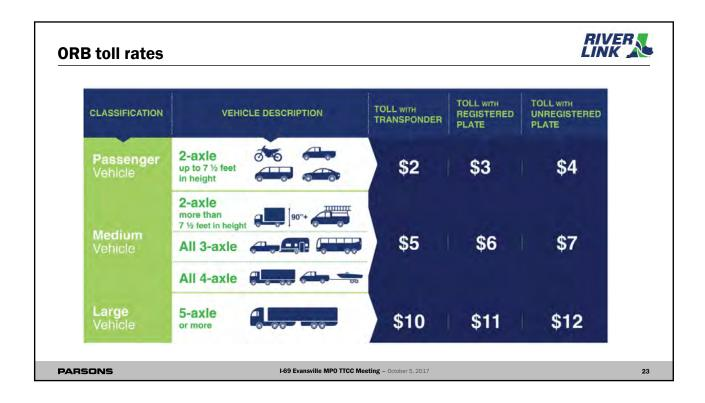
PARSONS

I-69 Evansville MPO TTCC Meeting - October 5, 2017

20







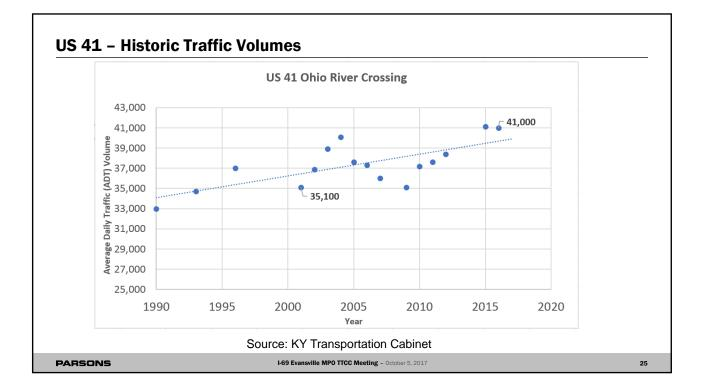
Assumptions - First Round of Toll Scenarios for Testing

- West Corridors
 - No US 41 bridges
 - 60% transponder usage initially
 - ORB toll rates initially, future escalation

Central Corridor #1

- 1 US 41 Bridge and 2 US 41 Bridges
- 60% transponder usage initially
- ORB toll rates same as West Corridors

I-69 Evansville MP0 TTCC Meeting - October 5, 2017



Scenario	Concept	Details	
1	2045 E+C No Build	2 US 41 bridges with no tolls	
2	West Corridor 1	0 US 41 bridges, I-69 at ORB toll rates	
3	West Corridor 2	0 US 41 bridges, I-69 at ORB toll rates	
4		2 US 41 bridges (free), I-69 at ORB toll rates	
5	Central Corridor 1	1 US 41 bridge (free), I-69 at ORB toll rates	
6		1 US 41 bridge (tolled, reduced auto rate), I-69 at ORB toll rates	

